

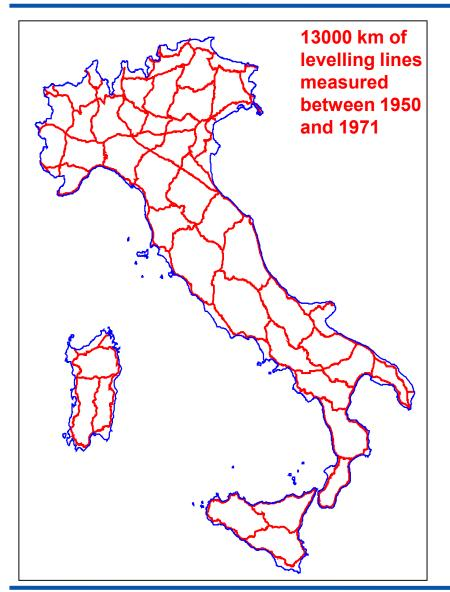
National Report of Italy

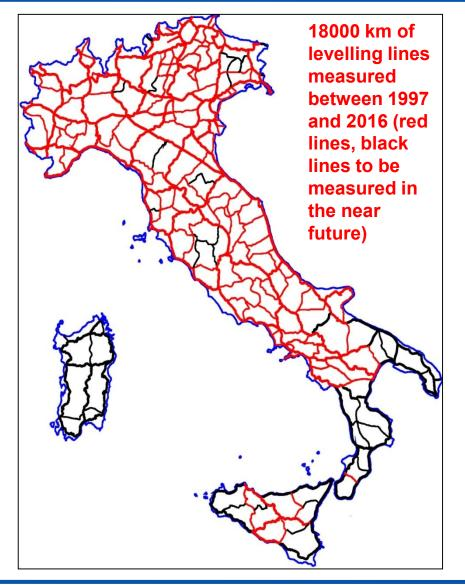






Italian leveling network











The considered leveling lines



- 33 leveling closed loops
- ~12900 km of leveling lines
- last campaigns in May- September 2016
- available gravity observations on ~50% of the total number of benchmarks

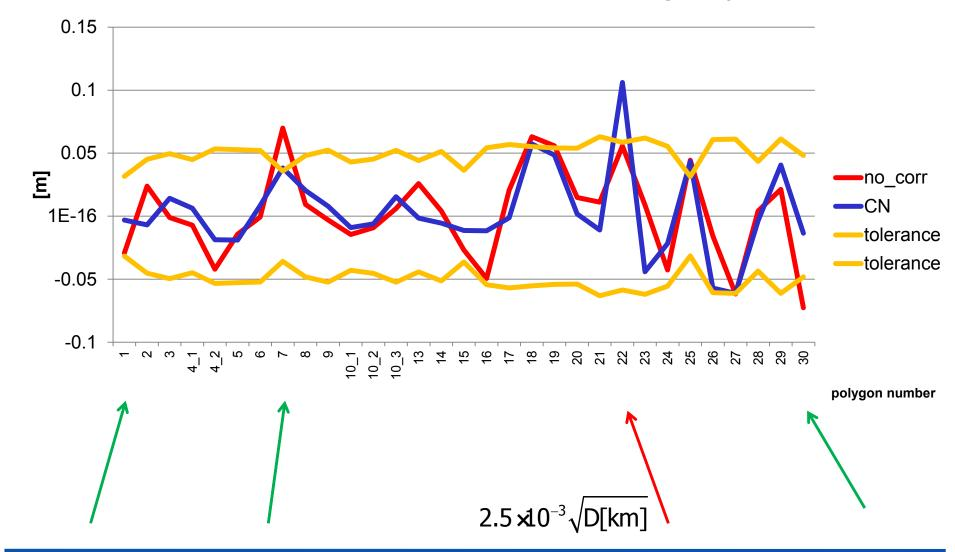






Normal correction

Misclosures based on predicted gravity









National GNSS infrastructure: RD

During 2014 IGM has implemented an update of RDN, the national GNSS network:

RDN2 network

It consists of

- 135 stations among which 80 belonged to former RDN network
- 26 EPN class A reference stations









National GNSS infrastructure: RD

During 2014 IGM has implemented an update of RDN, the national GNSS network:

RDN2 network

It consists of

- 135 stations among which 80 belonged to former RDN network
- 26 EPN class A reference stations









Thank for your attention



