Belgian National Report

EUREF related activities of:

- National Geographical Institute
- Royal Observatory of Belgium





AGN (Active Geodetic Network)

Daily and weekly solution with Bernese (about 60 stations)

EPN Densification project

beginning of 2015

from week 1656 (2 October 2011)

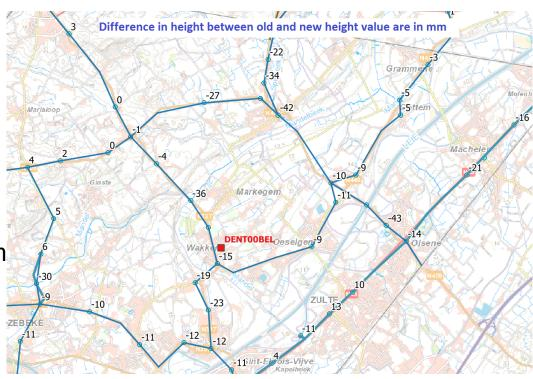
from week 1895 (7 May 2016)



Local update of levelling network

minor subsidence around EPN station of Dentergem

Height's from 1980's Subsidence around 15 mm





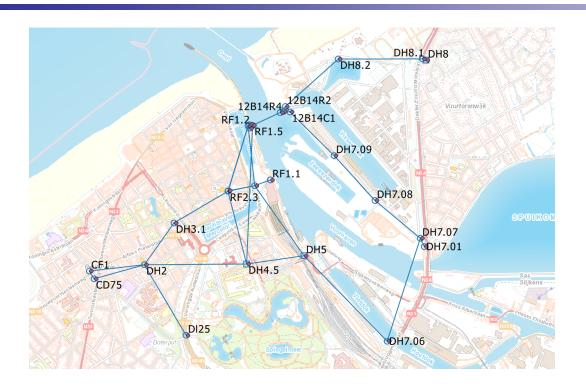
Tide gauge Ostend



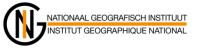
Classic leveling and GNSS observations



Tide gauge Ostend



Classic leveling
GNSS observations (for 7 days 24 hours)



Tide gauge Blankenberge



GNSS observations (for 7 days 24 hours)



Tide gauge Blankenberge

Up to 6cm difference in height !!!!!!!

