National report from Norway

by Olav Vestøl



Reference networks

- Two major national programs are about being completed
 - □ Densification of the EUREF89 network.
 - ☐ General plan for leveling and calculation of a new height system

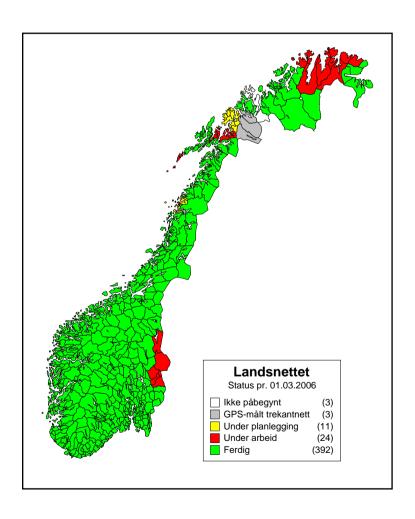


Hierarchy of the EUREF89 network

- **□** 3D-stations
 - ☐ 130 stations. The first realization of ETRS89 in Norway
 - 1994-1995
 - Processed by use of Gipsy
- Stamnett ("1st order network")
 - ☐ 770 points calculated in 1996
 - Adjustment of vectors of length ca 20 km
- ☐ Landsnett ("2nd order network")
 - A densification of Stamnett
 - **□** 10657 points so far...
 - Completed in 2007
- Old triangle network
 - All points recalculated. Completed in 2007
 - ☐ More than 50 000 points



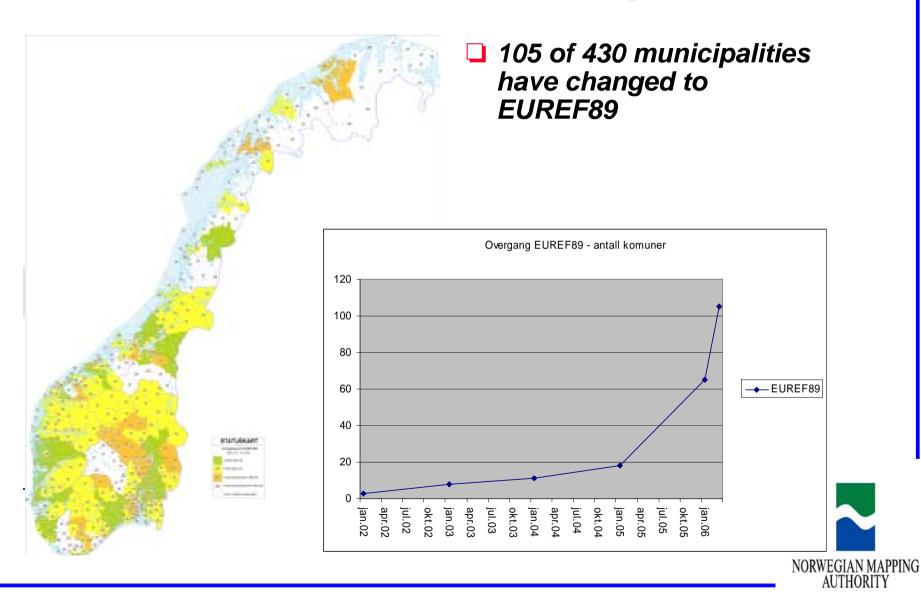
Landsnett ("2nd order network")



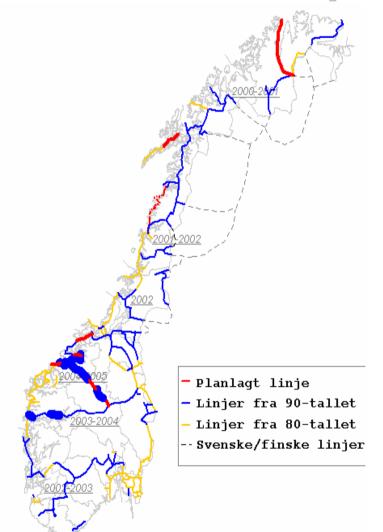
- ☐ Established in 400 of 430 municipalities
- ☐ The municipalities, the road authorities and other official and private organizations supports financially



EUREF89 in the municipalities



General plan for leveling



- ☐ The project started in 1980 as a cooperation with Sweden, Finland and Denmark within NKG
- ☐ The plan has been revised many times
- ☐ 10 000 km has been leveled (360 km/yr)
- ☐ The whole network consist of are 20 000 1st order bench marks (many of the old ones are destroyed.)



New height system

- More or less an extension of the new height systems in Sweden and Finland
 - ☐ Fundamental point is 'New Amsterdam Peil'
 - Normal heights
 - □ Epoch 2000
 - Zero tidal system
 - Probably a slightly different land uplift model

■ Name: NN2000



NN2000-heights in Landsnett

- □ Some Landsnett-points are leveled, but most of them are GPS-measured only
- ☐ However, a geoid model fitted to 2 100 points gps/leveling (height reference model) gives NN2000 heights better than 3 cm
 - ✓ If the distance to the nearest gps/leveling point is more than
 10-15 km the accuracy is lower
- ☐ More leveling is necessary to obtain reliable NN2000 heights in the Landsnett countrywide



